SEX, AGE, AND BODY SIZE DISTRIBUTIONS OF WESTERN SANDPIPERS DURING THE NONBREEDING SEASON WITH RESPECT TO LOCAL HABITAT

GUILLERMO FERNÁNDEZ¹ AND DAVID B. LANK

Centre for Wildlife Ecology, Department of Biological Sciences, Simon Fraser University, 8888 University Drive, Burnaby, BC V5A 1S6, Canada

Abstract. We documented the local density and sex, age-class, and body size distributions of Western Sandpipers (Calidris mauri) among habitats at Bahía Santa María, northwestern Mexico, during the nonbreeding season. Three habitats were recognized: brackish flats, mangroves, and cattail marshes, which we ranked as richest to poorest in food resources and safest to most dangerous in predation danger. Western Sandpiper population structure differed among habitats. Bird densities were highest in brackish flats, the richest and safest habitat, and males and adults of both sexes were overrepresented. In cattail marshes, which appeared to be the poorest and most dangerous habitat, bird densities were lower, and the sex ratio and age ratios within each sex were more even. In mangroves, bird densities were similar to those in cattail marshes, but sex and age ratios were similar to those in brackish flats. Exposed culmen, an index of structural size, was not related to habitat use in either sex. Body mass of immature males was more variable than that of adults among habitats and immature males gained mass throughout the winter. Birds in brackish flats and mangroves were initially heavier, but tended to lose mass, whereas birds in cattail marshes were initially lighter, but tended to gain mass. Mass distributions thus converged in late winter. While the social and ecological causes and significance of differential sex and age-class distributions among habitats remain largely unquantified, evidence from this and previous studies suggests that nonbreeding population structure is a common phenomenon with important implications for migratory shorebirds.

Key words: Calidris mauri, density-dependent competition, habitat quality, local distribution, nonbreeding season, predation danger, Western Sandpiper.

Distribución de los Sexos, Clases de Edad y Tamaño de *Calidris mauri* con respecto al Tipo de Hábitat Durante la Época No-Reproductiva

Resumen. Se determinó la densidad y distribución de los sexos, clases de edad y tamaño de Calidris mauri en diferentes hábitats de Bahía Santa María, noroeste de México, durante la época no-reproductiva. Se reconocieron tres hábitats: planicies lodosas, manglares y tulares, los cuales se clasificaron de mayor a menor con respecto a la densidad de invertebrados y de menor a mayor con respecto al riesgo de depredación. La estructura poblacional de C. mauri difirió entre hábitats. La densidad de aves fue alta en planicies lodosas, el hábitat con mayor densidad de invertebrados y menor riesgo de depredación, y los machos y los adultos de ambos sexos estuvieron sobre-representados en este tipo de hábitat. En tulares, el hábitat que pareció tener la menor densidad de invertebrados y el mayor riesgo de depredación, la densidad de aves fue más baja y la proporción de sexos y edades en cada sexo fue similar. En manglares, la densidad de aves fue similar a la observada en tulares, pero la proporción de sexos y edades fue similar a la observada en planicies lodosas. El culmen expuesto, un índice del tamaño estructural, no se relacionó con el uso del hábitat en ninguno de los sexos. El peso de los machos inmaduros fue más variable entre hábitats que el de los machos adultos, y los machos inmaduros aumentaron su peso durante el invierno. Las aves en planicies lodosas y manglares fueron inicialmente más pesadas pero tendieron a perder peso, mientras que las aves en tulares fueron inicialmente más ligeras pero ganaron peso. Por lo tanto, la distribución de los pesos corporales convergió entre hábitats a fines del invierno. Aunque el origen y el significado social y ecológico de la distribución diferencial de sexos y clases de edad permanecen en gran parte sin ser cuantificados, este y estudios previos muestran que la estructura de poblaciones no-reproductivas es un fenómeno común, el cual presenta implicaciones importantes para las poblaciones de aves playeras migratorias.

Manuscript received 20 July 2005; accepted 26 April 2006.

¹ Present address: Unidad Ácadémica Mazatlán, Înstituto de Ciencias del Mar y Limnología, Universidad Nacional Autónoma de México, Apdo. Postal 811, Mazatlán 82040, Sinaloa, Mexico. E-mail: gfernandez@ ola.icmyl.unom.mx

INTRODUCTION

Habitat choice by birds is a dynamic process affected by many factors. Individuals often choose among habitats that differ in foraging profitability, competition, and level of predation danger (Fretwell and Lucas 1970, Lima and Dill 1990, Sutherland 1996). If individuals or classes of individuals differ in their ability to exploit resources among habitats, for example through differences in foraging morphology, then specialization in different habitats may optimize foraging profitability for different individuals (Zharikov and Skilleter 2002). Different abilities can thus generate differential distributions within a population. Differential distributions would be further favored if asymmetric competition for food occurs, in which the competitive balance changes among habitats. Finally, if the level of predation danger also varies among habitats, individuals will not necessarily select habitats based solely on energetic return. Instead, those individuals with higher vulnerability or lower energetic demands may accept lower energetic returns in order to forage in habitats that are safer (Warnock 1990, Cresswell 1994, Dierschke 1998, Ydenberg et al. 2002, Whitfield 2003). Thus, differences in body size and body condition among competitors affect each individual's best habitat choice, by influencing its ability to acquire resources and its susceptibility to competition and predation (Sutherland 1996).

Many species of migratory shorebird exhibit differential habitat distribution patterns in which sex and age classes are spatially segregated, either latitudinally (Myers 1981, Shepherd et al. 2001, Nebel et al. 2002) or among habitats on a local scale (Cresswell 1994, Warnock 1994, Zharikov and Skilleter 2002, Whitfield 2003, Shepherd and Lank 2004). The underlying mechanisms responsible for such patterns, and their consequences, are poorly understood (Ruiz et al. 1989, Warnock 1994, Nebel et al. 2002, O'Hara et al. 2005). Although shorebirds can move among a variety of habitats, their ability to do so does not suggest a lessened dependence on any given one (Warnock and Takekawa 1995, Shepherd and Lank 2004).

We examined patterns of habitat distribution of Western Sandpipers (*Calidris mauri*) wintering in Bahía Santa María ("Santa María"), located in northwestern Mexico. On the nonbreeding grounds, Western Sandpipers are partially segregated by sex and age class, with males predominant in the north, and older birds predominant in the center of the range (Nebel et al. 2002). Local age-class segregation by habitat also occurs (Warnock and Takekawa 1995, Buenrostro et al. 1999). Like many other shorebirds, Western Sandpipers may defend feeding territories on the wintering grounds (Tripp and Collazo 1997), but in general their population structure consists of broadly overlapping home ranges (Warnock and Takekawa 1996). Relative to other calidrid sandpipers, Western Sandpipers are highly sexually dimorphic, with females about 10% heavier and 15% longer-billed than males (Cartar 1984). The Western Sandpiper is well suited for studying patterns of differential habitat distribution, because this sexual dimorphism in bill morphology and body size correlates with sexrelated differences in foraging behavior and vulnerability to predation that may affect habitat use decisions (Burns and Ydenberg 2002, Ydenberg et al. 2002, Mathot and Elner 2004).

Over 350 000 Western Sandpipers, or 10% of the global population (Bishop et al. 2000), spend the winter at Santa María. Western Sandpipers are widely distributed among a mosaic of habitats (Engilis et al. 1998). The primary objectives of this study were to determine the density and the sex, age-class, and size distributions of Western Sandpipers within this mosaic, and to suggest potential explanations for the observed patterns. We recognized three habitats used by Western Sandpipersbrackish flats, mangroves, and cattail marshes-that we expected to differ with respect to prey density and level of predation danger. Prey density for estuarine shorebirds is often a function of nutrient input, hydrology, and sediment grain size, and has typically been sampled directly (Colwell and Landrum 1993, Zharikov and Skilleter 2002, Rodrigues et al. 2006). The level of predation danger includes both the abundance of predators and aspects of the structure of the habitat (Lank and Ydenberg 2003). For small shorebirds, feeding closer to cover entails a higher risk both of being attacked by an avian predator and of the attack being successful (Leger and Nelson 1982, Cresswell 1994, Whitfield 2003, Dekker and Ydenberg 2004). We therefore recorded predator encounter frequency and estimated distance to cover to rank the habitats with respect to relative level of predation danger.

METHODS

STUDY AREA

This research was conducted at Santa María (25°02'N, 108°18'W), about 90 km northwest of Culiacán City, northwestern Mexico. Santa María is the largest wetland on the Sinaloa coast, and is composed of 1350 km² of a diverse habitat mosaic, which includes an outer bay, intertidal mudflats, mangroves, brackish flats, emergent brackish marshes, and freshwater marshes (Engilis et al. 1998). Study sites were located on the east side of the wetland, just south of the village of La Reforma, covering an area of approximately 180 km² (15 km \times 12 km). The distance between study sites ranged from 0.3 km to 13 km. Three habitats were recognized: brackish flats, mangrove-salt marsh flats, and cattail marshes. Brackish flats were large areas ranging from completely open unvegetated flats to sparsely vegetated areas with Scirpus spp. and Salicornia spp. The mangrove-salt marsh flats ("mangroves") were smaller open flats broken up by patches of mangroves. Mangroves were dominated by black mangrove (Avicennia germinans) with some emergent vegetation, mainly Spartina spp. and Salicornia spp. The cattail marshes were small beaches in freshwater areas, adjacent to extensive stands of cattails (Typha spp.) with other secondary vegetation, such as Scirpus spp., Atriplex spp., and Chenopodium spp. Brackish flats and mangroves are not affected by daily tidal cycles, but may be flooded twice a month during spring tides, with the highest tides in December. In cattail marshes, the water level is affected by the amount of rain and agricultural runoff during summer and winter, respectively.

DATA COLLECTION

We trapped and observed Western Sandpipers at over 100 locations in the wetland during three winters: November to February of 1999– 2000, and December to February of 2000–2001 and 2001–2002. We used mist nets accompanied by broadcasts of Western Sandpiper alarm calls to capture sandpipers during morning sessions (e.g., 07:00 to 11:00). At the time of capture, we measured body mass (± 0.5 g) and bill (exposed culmen, ± 0.1 mm). Each bird was sexed based on bill measurements (female ≥ 24.8 mm, male ≤ 24.2 mm; Page and Fearis 1971), and aged as an immature (<1 year old) or adult based on plumage coloration and wear of primary feathers (Page et al. 1972, O'Hara et al. 2002). Birds were banded with a U.S. Geological Survey aluminum band and unique combinations of Darvic[®] color bands. All morphological measurements and age-class classifications were made by GF. In total, we trapped 1818 Western Sandpipers; 3% (57) of unknown sex were excluded from analyses.

Between January and February of 2000 and 2001, we estimated the density of Western Sandpipers and benthic prey density as an index of resource quality in each habitat. Sandpiper density was estimated using 50 m \times 50 m (0.25 ha) plots randomly situated in each habitat. Given the habitat configuration, density observation plots in mangroves and cattail marshes were relatively closer to vegetation cover (<200 m), whereas distances between plots and vegetation cover varied greatly in brackish flats (evenly sampled: close to cover, <200 m; intermediate, 200-900 m; and far from cover, >1000 m). In each plot, all Western Sandpipers were counted at 20 min intervals for at least 3 hr, and an average sandpiper density per plot per day was calculated. Sediment cores were collected where Western Sandpipers were feeding. Cores were extracted using a modified 60 cc syringe (2.6 cm inner diameter, with the apex sliced off and the edge beveled). In both years, cores were collected in a randomly selected foraging site by inserting the syringe 3 cm into the sediment. Sampling frequency varied among years and habitat types depending on access and funding. In 2000, 54 cores were collected from brackish flats and 36 from mangroves; in 2001, 36 cores were collected from brackish flats, 10 from mangroves, and 5 from cattail marshes. Sediment cores were extruded in situ, inserted into appropriately labeled plastic bags, and placed in a freezer. After thawing, samples were washed with distilled water through a 0.5 mm sieve to separate the macrofauna fraction of invertebrates following the methods of Sutherland et al. (2000). Invertebrate taxa were identified and counted to estimate potential prey density.

In 2001 and 2002, we estimated distances from sandpiper capture sites to the nearest vegetation cover. We used these relative distances as an *a priori* index of the relative level of predation danger of each habitat (sensu Lank and Ydenberg 2003). In all three winters, the raptor encounter rate (raptors hr^{-1}) was estimated for each habitat using a point-count method based on the number of raptors noted in 469 hours of fieldwork. The most common predators of Western Sandpipers were Peregrine Falcons (*Falco peregrinus*) and Merlins (*F. columbarius*). In addition, sandpipers occasionally responded to encounters with Northern Harriers (*Circus cyaneus*).

STATISTICAL ANALYSIS

We assumed that trapped birds were representative of the populations using each habitat type. To assess variation in population structure among habitats and throughout the winter, we analyzed the proportion of males, and adults within each sex, using a mixed-model AN-COVA with the effects of habitat and day of capture as covariates, and controlling for annual variation. The effect of habitat on bird and prey densities was analyzed using one-way ANOVA, controlling for annual variation. To produce more normal distributions for parametric analyses, bird and prey densities were log transformed prior to analysis, and the proportion of males and adults within each sex were arcsine square-root transformed. The small sample size of invertebrate cores for cattail marshes limited our power to detect differences in this habitat type. Due to differences in habitat characteristics, the radius for raptor detection, and therefore instantaneous sampling area, differed among habitats. Typical detection radii by observers were estimated as 200 m, 140 m, and 80 m for brackish flats, mangroves, and cattail marshes, respectively. To account for these differences, raptor encounter rates were adjusted by dividing by 1.0 for brackish flats, 0.7 for mangroves, and 0.4 for cattail marshes. Habitat differences in adjusted raptor encounter rates were investigated using a mixed-model ANCOVA, weighted by relative observation time, with the effects of habitat and day of observation as covariates, and controlling for annual variation. Adjusted raptor encounter rates were log transformed prior to analysis to meet the assumptions of normality for parametric analyses.

Since females are typically larger than males (Cartar 1984), all exposed culmen and body mass analyses were done separately by sex. We compared exposed culmen length as an index of structural size for nonbreeding Western Sandpipers and analyzed variation with respect to effects of age class, habitat, and their interaction, while controlling for annual variation, using a mixed-model ANOVA. We analyzed body mass differences for effects of age class, habitat, and day of capture using these variables and their interaction terms as covariates, and controlling for annual variation, using a mixed-model ANCOVA. We considered statistical test results to be significant at P <0.05, except for interaction terms, which we considered significant at P < 0.10, since significance tests for interaction terms have lower power than those for main effects (Littell et al. 1991). When interaction terms were not significant, models were reduced to their most parsimonious form based on Type III sum of squares. We report least-squares means $(\pm 95\% \text{ CI})$ taking the other factors and annual variation into account. We used the Tukey-Kramer test for pair-wise post-hoc comparisons. All statistical tests were performed using SAS version 8.2 (SAS Institute 2002).

RESULTS

PREY DENSITY AND PREDATION DANGER

The invertebrate community sampled in sediment cores consisted of Diptera (primarily chironomid larvae, tipulids, muscids, and ephydrids), Hymenoptera, Homoptera, and Lepidoptera. Cores from brackish flats had higher invertebrate densities than those from mangroves and cattail marshes ($F_{2,110} = 12.2, P <$ 0.01; Table 1). Adjusted raptor encounter rates of 0.4 \pm 0.1 raptors hr⁻¹ did not differ throughout the winter $(F_{1,129} = 1.0, P =$ 0.32), nor among habitats ($F_{2,129} = 0.4, P =$ 0.69; Table 1). Since our raptor encounter rates are not adjusted for the densities of Western Sandpipers in each habitat, they do not index potential per capita encounter rates. In terms of habitat-specific predation danger, brackish flats were the most open, and thus potentially the safest; cattail marshes were most enclosed, and thus potentially most dangerous; and mangrove

TABLE 1. Western Sandpiper population structure and prey and raptor abundance with respect to habitat type in Bahía Santa María, northwestern Mexico, during the nonbreeding seasons of 1999–2001. Least-squares means (\pm 95% CI) are reported, controlling for annual variation, and sample sizes are given in parentheses. Sample size for bird density = number of observation plots surveyed, for sex and age composition = number of birds, for prey density = number of sediment cores, and for raptor encounter rate = number of survey hours.

			Habitat type	
		Brackish flats	Mangroves	Cattail marshes
Bird density (birds ha ⁻¹) Sex composition (proportion male) Age composition (proportion adult)	Females Males	$\begin{array}{c} 448 \pm 130 \ (20)^* \\ 0.78 \pm 0.04 \ (865)^* \\ 0.79 \pm 0.06 \ (188) \\ 0.86 \pm 0.06 \ (677) \end{array}$	$\begin{array}{c} 179 \pm 198 \ (7) \\ 0.64 \pm 0.06 \ (578) \\ 0.78 \pm 0.08 \ (200) \\ 0.84 \pm 0.06 \ (378) \end{array}$	94 \pm 230 (5) 0.55 \pm 0.08 (318) 0.49 \pm 0.12 (130)* 0.48 \pm 0.10 (188)*
Prey density (individuals mL ⁻¹) Adjusted raptor encounter rate (raptors hr ⁻¹)		$0.14 \pm 0.02 (90)^{*}$ $0.3 \pm 0.1 (247)$	0.05 ± 0.02 (46) 0.4 ± 0.2 (86)	0.03 ± 0.08 (5) 0.4 ± 0.2 (136)

* Denotes significant difference from other habitats, P < 0.05.

habitat was more variable, and intermediate with regard to distance to vegetation (Fig. 1). Combining similar raptor encounter rates with differential distances to cover implies that, all else being equal, brackish flats are the safest and cattail marshes the most dangerous habitats for sandpiper (Table 2).

WESTERN SANDPIPER DENSITIES AND POPULATION STRUCTURE

Densities of Western Sandpipers ranged from 94 to 448 birds ha⁻¹ and differed among habitats ($F_{2,28} = 4.4$, P = 0.02); brackish flats

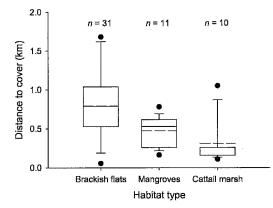


FIGURE 1. Distances to nearest vegetation cover from Western Sandpiper trapping sites in three habitat types in Bahía Santa María, northwestern Mexico, during the nonbreeding seasons of 2000– 2001. The box and whiskers plots show the mean as a dotted line and the median as a solid line (a solid line with no dotted line indicates median = mean), and 5% and 95% (circles), 10% and 90% (whiskers), and 25% and 75% (box) quartiles.

had higher densities than mangroves and cattail marshes (Table 1). Sex ratios did not differ throughout the winter ($F_{1.108} = 2.6, P = 0.20$), but were significantly different among habitats $(F_{2,108} = 12.0, P < 0.01)$. Samples of Western Sandpipers netted in cattail marshes had even sex ratios, while those from mangroves and brackish flats were increasingly male-biased (Table 1). Within sexes, age-class composition did not differ throughout the winter (females: $F_{1,108} = 1.0, P = 0.32$; males: $F_{1,108} = 3.6, P =$ 0.06). Adults of both sexes were overrepresented in brackish flats and mangroves (78%–86%), but the adult:immature ratio was nearly even in cattail marshes (females: $F_{2,108} = 7.4$, P < 0.01; males: $F_{2,108} = 18.8$, P < 0.01; Table 1).

WESTERN SANDPIPER BODY SIZE AND MASS

The exposed culmen of females did not differ in length between age classes ($F_{1,512} = 0.4$, P =0.53) or among habitats ($F_{2,512} = 0.1, P =$ 0.90). Female body masses varied throughout the winter with respect to age class and habitat $(\text{day} \times \text{age} \times \text{habitat:} F_{2,504} = 4.9, P < 0.01).$ Due to the statistical interaction, subsequent analyses of body mass were conducted by age class. In immature females, there were no significant differences in temporal patterns among habitats (habitat: $F_{2,132} = 0.1$, P =0.88; day × habitat: $F_{2,130} = 1.0$, P = 0.35), nor did body mass change during the winter period $(F_{1,132} = 2.3, P = 0.12)$. Conversely, body mass of adult females varied throughout the winter with respect to habitat (day \times habitat: $F_{2.372} =$

	Habitat type			
	Brackish flats	Mangroves	Cattail marshes	
Environment				
Prey	High	Low	Low?	
Predation danger	Low	Intermediate	High	
Inferred overall ranking	Best	Intermediate	Worst	
Population structure				
Bird density	High	Low	Low	
Sex ratio	Male-biased	Male-biased	Even	
Age ratio	Adult-biased	Adult-biased	Even	
Body size	NSD	NSD	NSD	
Body mass	Heavy	Heavy	Light	
Mass change	Decreased	Decreased	Increased	
Inferred interference	High	Intermediate	Low	

TABLE 2. Summary of habitat rankings with respect to environmental conditions and Western Sandpiper population structure, and inferred levels of overall suitability and interference competition in Bahía Santa María, northwestern Mexico, during the nonbreeding seasons of 1999–2001. NSD = no significant difference.

9.5, P < 0.01). Adult mass decreased slightly in brackish flats and mangroves, while in cattail marshes mass increased over the winter period (Fig. 2). Controlling for seasonal variation, adult females in brackish flats and mangroves were heavier than those in cattail marshes ($F_{2.372} = 11.4$, P < 0.01; Fig. 3).

Adult males had longer exposed culmens than immature males (22.7 \pm 0.0 mm vs. 22.4 \pm 0.1 mm; $F_{1,1237} = 13.1$, P < 0.01), but exposed culmen length did not differ among habitats $(F_{2,1237} = 2.0, P = 0.13)$. Body mass did not differ throughout the winter with respect to male age class and habitat (day × age × habitat: $F_{2,1229} = 1.0, P = 0.35$). Age classes differed in body mass among habitats (age × habitat: $F_{2,1231} = 2.8, P = 0.05$). Adult males were heavier than immature males in brackish flats and cattail marshes, and body masses of immatures were more variable among habitats than those of adults (Fig. 3). Changes in body mass throughout the winter differed between

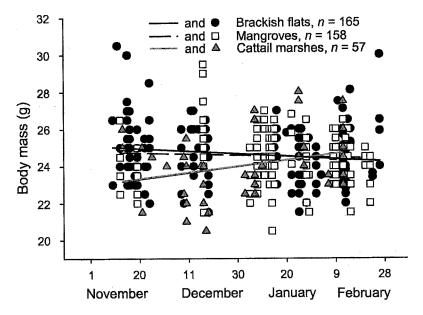


FIGURE 2. Body mass of adult female Western Sandpipers with respect to habitat type in Bahía Santa María, northwestern Mexico, during the nonbreeding seasons of 1999–2001.

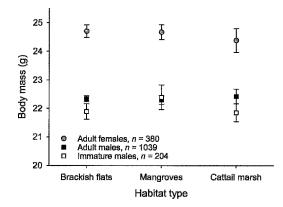


FIGURE 3. Body mass of Western Sandpipers with respect to sex and age class and habitat type in Bahía Santa María, northwestern Mexico, during the nonbreeding seasons of 1999–2001. Least-squares means (\pm 95% CI) are shown controlling for seasonal and annual variation, and interaction terms.

age classes (day × age: $F_{1,1231} = 8.0$, P < 0.01); immature males increased mass during the winter period, while we detected no weight change in adult males (Fig. 4a). Variation in body mass throughout the winter also differed with respect to habitat (day × habitat: $F_{2,1231} =$ 7.0, P < 0.01); males maintained weight in brackish flats and mangroves, and increased weight in cattail marshes over the winter period (Fig. 4b). We summarize our results among habitats with respect to environmental variables and population structure in Table 2.

DISCUSSION

We documented prey density, predation danger, and Western Sandpiper population structure across three habitats at Santa María during the nonbreeding season. Brackish flats had the highest prey density and lowest level of predation danger, and we expected them to be favored over other habitats. Cattail marshes had lower prey densities and the highest level of predation danger, suggesting that they should be the least preferred habitat, all else being equal. Mangrove areas ranked as intermediate with regard to both prey densities and predation danger. Consistent with these rankings, brackish flats supported the highest densities of Western Sandpipers, which would further lower the per capita predation probability for these individuals, but also potentially increase competition for food. Indeed, we found that birds in

brackish flats tended to lose weight as the season progressed. In contrast, in cattail marshes population densities were lowest and birds tended to gain weight over the winter.

There is considerable debate about the relative importance of food resources, predators, and competitors in determining local and latitudinal distributions of wintering shorebirds (Cresswell 1994, Warnock 1994, Nebel et al. 2002, Zharikov and Skilleter 2002, Whitfield 2003). At Santa María, Western Sandpiper density covaried positively with prey distribution among habitats, as generally predicted under "competition for resources" models (Parker and Sutherland 1986). In the absence of competition, all individuals should feed in the habitat with the most food per individual, and utilize the safest habitat. For shorebirds, safety is likely to be greater as density increases (Cresswell 1994, Whitfield 2003); thus, there is an additional negative selection against dispersing into sites with lower bird densities. Our observed patterns of population density thus present a prima facie case that density-dependent competition results in certain individuals using habitats with a lower "basic suitability" (sensu Fretwell and Lucas 1970) in terms of both resources and predation danger. At certain sites in brackish flats and mangroves, a small proportion of the population (5%-7%) defended territories for hours (Fernández Aceves 2005), a clear expression of competition for resources, which could cause subordinate individuals to move into less preferred sites.

The proportion of females and immatures was higher in less preferred habitats, suggesting asymmetry in competitive abilities, and possibly despotic displacement of these classes of birds (Marra and Holmes 2001). In Western Sandpipers, adults are more selective in their use of winter habitats during low tide than immatures (Warnock and Takekawa 1995), suggesting that adults may have excluded immatures from the most profitable habitat as a function of bird densities. However, there is no conclusive direct evidence supporting these competitive asymmetries between sexes and age classes in Western Sandpipers (O'Hara et al. 2005). Small sandpipers do not form stable dominance relationships, and adults do not necessarily win aggressive interactions with immatures more often than expected (Harrington and Groves 1977, Warnock 1994).

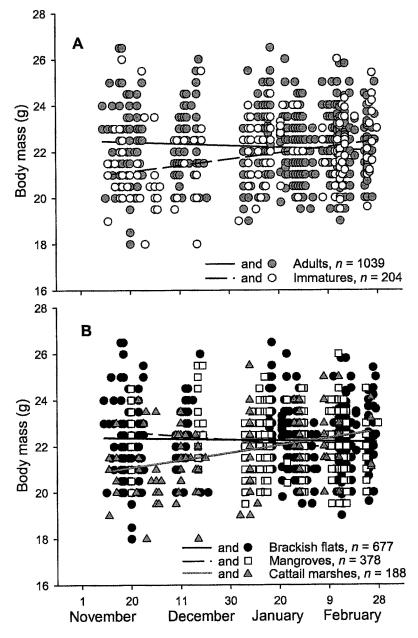


FIGURE 4. Body mass of male Western Sandpipers in Bahía Santa María, northwestern Mexico, during the nonbreeding seasons of 1999–2001, with respect to age classes (A) and habitat types (B).

An alternative possibility to competitive displacement from a globally preferred habitat is that birds with different morphologies, experience, or other attributes specialize in different habitats (Ydenberg et al. 2002, Zharikov and Skilleter 2002). In Western Sandpipers, the sexual dimorphism in bill length, which correlates with different foraging techniques, may result in a degree of sex-specific niche segregation and consequent resource partitioning (Mathot and Elner 2004). The longer bills of females provide them with a larger potential foraging niche, thus the use of cattail marshes may not be as unprofitable for females as for males. However, the "differential resource partitioning" hypothesis does not obviously account for age-class segregation. Also, although cattail marshes appear to be resource poor, this conclusion is based on a very small sample of substrate cores. It is possible that cattail marshes have higher prey densities than observed because of their finer-grained sediments and proximity to agricultural land.

Within sexes and age classes, we found no evidence of differences in structural size of birds among habitats, but there were some intriguing patterns in mass. Western Sandpipers in brackish flats and mangroves were initially heavier on average, but tended to experience slight mass loss over the winter, while sandpipers in cattail marshes were initially lighter, but tended to gain mass during the winter. This pattern was replicated in all three winters, with large sample sizes. The initial difference in mass among habitats is consistent with mass-selected habitat choice under differential predation danger (Ydenberg et al. 2002). Lighter birds may select cattail marshes as foraging habitat because they are better able to evade predators than heavier birds (Burns and Ydenberg 2002, Ydenberg et al. 2002); reduced competition in the cattail marshes may compensate for increased predation pressure and make this habitat more profitable than the more densely populated brackish flats.

The seasonal pattern in mass changes among habitats could involve at least two processes: (i) the movement of leaner birds among habitats to increase their body condition (Ydenberg et al. 2002), and (ii) the selective predation of leaner birds in cattail marshes over the winter, perhaps because of greater risk-taking by these birds when feeding (Dierschke 2003). Resightings of individually color-banded birds argue against redistribution among habitats. Within and among winters, most birds were resighted in the same habitat in which they were banded (all years combined, within winter: 72%, n = 90birds; among winters: 60%, n = 30 birds; GF, unpubl. data), suggesting some consistency in habitat usage (but see Warnock and Takekawa 1995). If individuals differentially changed in body mass among habitats, the observed pattern could relate to habitat-specific changes in predation danger, feeding conditions, foraging abilities, or competition (Cresswell 2003, Piersma et al. 2003). We did not detect a seasonal change in raptor encounter rates

among habitats throughout the winter. Birds in cattail marshes had higher vigilance and were in larger flocks than those in brackish flats, but vigilance and flock size tended to decrease in all habitats over the season (Fernández Aceves 2005). We have no direct information about changes in food availability, but the extent of water cover in each habitat decreased throughout the winter, likely reducing foraging area, increasing forager density, and potentially increasing competition in all habitats. Consistent with this idea, birds tended to increase their foraging intensity in all habitats over the season (GF, unpubl. data).

Individuals are distributed not only in relation to the resources they require, but also in relation to their competitors (Sutherland 1996). Several shorebird species studied during the nonbreeding season aggregate in areas of higher prey density, yet avoid each other to reduce interference competition (Goss-Custard 1980). We have shown a nonrandom sex and age-class distribution across habitats, with age- and habitat-specific patterns of mass change over the winter period. Understanding the proximate mechanisms controlling individual patterns of habitat use and seasonal mass changes requires more research, in particular on the interplay between social and foraging behavior in wintering Western Sandpipers. However, the fact remains that differential habitat distributions exist within nonbreeding shorebird populations and habitat quality depends on both benefits (food abundance and safety) and costs (interference competition). Habitat loss could be a major factor affecting these interconnected patterns of habitat distribution because of increased density-dependent competition (Goss-Custard et al. 1995). Thus, effective conservation of shorebird populations must include an understanding of local habitat distributions during the nonbreeding season.

ACKNOWLEDGMENTS

Numerous individuals provided field assistance, in particular V. Antonio, A. Castillo, M. Guevara, E. Loaiza, and U. Noriega. Patolandia Hunting Club provided logistical support during fieldwork. We thank the Cazares-Medina family for their help during fieldwork, and M. González, X. Vega, the González-Bernal family, and the Escuela de Biología–Universidad Autónoma de Sinaloa for support in Culiacán. This research was financially supported by the Centre for Wildlife Ecology at Simon Fraser University, the Canadian Wildlife Service's Latin American Program, and Patolandia Hunting Club. Additional financial support was provided by Pronatura Noroeste, American Wildlife Research Foundation, Lincoln Park Neotropic Fund, and a Segal Travel Grant. Graduate scholarships from the Mexican National Council for Science and Technology (CONACYT, No. 90768), a Government of Canada Award, and a President's Ph.D. Research Stipend were awarded to GF. Birds were banded under Mexican (Dirección General de Vida Silvestre: 3876, 3278, and 3592) and Canadian (#20383-D) bird-banding permits, and procedures were approved by the Simon Fraser University Animal Care Facility Committee (No. 552-B). We thank R. W. Butler, S. M. Haig, E. Krebs, K. J. Mathot, N. Warnock, R. C. Ydenberg, and an anonymous reviewer for constructive comments on previous versions of this manuscript. This work was part of GF's doctoral dissertation at Simon Fraser University.

LITERATURE CITED

- BISHOP, M. A., P. M. MEYERS, AND P. F. MCNELEY. 2000. A method to estimate migrant shorebird numbers on the Copper River Delta, Alaska. Journal of Field Ornithology 71:627–637.
- BUENROSTRO, M. A., N. WARNOCK, AND H. DE LA CUEVA. 1999. Wintering Western Sandpipers *Calidris mauri* at Estero Punta Banda, Baja California, México. Wader Study Group Bulletin 88:59–63.
- BURNS, J. G., AND R. C. YDENBERG. 2002. The effects of wing loading and gender on the escape flights of Least Sandpipers (*Calidris minutilla*) and Western Sandpipers (*Calidris mauri*). Behavioral Ecology and Sociobiology 52:128–136.
- CARTAR, R. V. 1984. A morphometric comparison of Western and Semipalmated Sandpipers. Wilson Bulletin 96:277–286.
- COLWELL, M. A., AND S. L. LANDRUM. 1993. Nonrandom shorebird distribution and finescale variation in prey abundance. Condor 95:94–103.
- CRESSWELL, W. 1994. Age-dependent choice of Redshank (*Tringa totanus*) feeding location: profitability or risk? Journal of Animal Ecology 63:589–600.
- CRESSWELL, W. 2003. Testing the mass-dependent predation hypothesis: in European Blackbirds poor foragers have higher overwinter body reserves. Animal Behaviour 65:1035–1044.
- DEKKER, D., AND R. C. YDENBERG. 2004. Raptor predation on wintering Dunlins in relation to the tidal cycle. Condor 106:415–419.
- DIERSCHKE, V. 1998. High profit at high risk for juvenile Dunlins *Calidris alpina* stopping over at Helgoland (German Bight). Ardea 86:59–69.
- DIERSCHKE, V. 2003. Predation hazard during migratory stopover: are light or heavy birds under risk? Journal of Avian Biology 34:24–29.
- ENGILIS, A., JR., L. W. ORING, E. CARRERA, J. W. NELSON, AND A. MARTINEZ-LOPEZ. 1998. Shorebird surveys in Ensenada Pabellones and Bahia Santa Maria, Sinaloa, Mexico: critical

winter habitats for Pacific Flyway shorebirds. Wilson Bulletin 110:332–341.

- FERNÁNDEZ ACEVES, G. J. 2005. Ecological and social factors affecting the local habitat distribution of Western Sandpipers wintering at Bahía Santa María, northwest México. Ph.D. dissertation, Simon Fraser University, Burnaby, British Columbia, Canada.
- FRETWELL, S. D., AND H. J. LUCAS JR. 1970. On territorial behaviour and other factors influencing habitat distribution in birds. Acta Biotheoretica 19:16–36.
- GOSS-CUSTARD, J. D. 1980. Competition for food and interference among waders. Ardea 68:31–52.
- GOSS-CUSTARD, J. D., R. W. G. CALDOW, R. T. CLARKE, S. E. A. LE. V. DIT DURRELL., A. J. URFI, AND A. D. WEST. 1995. Consequences of habitat loss and change to populations of wintering migratory birds: predicting the local and global effects from studies of individuals. Ibis 137:S56–S66.
- HARRINGTON, B. A., AND S. GROVES. 1977. Aggression in foraging migrant Semipalmated Sandpipers. Wilson Bulletin 89:336–338.
- LANK, D. B., AND R. C. YDENBERG. 2003. Death and danger at migratory stopovers: problems with "predation risk." Journal of Avian Biology 34:225–228.
- LEGER, D. W., AND J. L. NELSON. 1982. Effects of contextual information on behavior of *Calidris* sandpipers following alarm calls. Wilson Bulletin 94:322–328.
- LIMA, S. L., AND L. M. DILL. 1990. Behavioural decisions made under the risk of predation: a review and prospectus. Canadian Journal of Zoology 68:619–640.
- LITTELL, R. C., R. J. FREUND, AND P. C. SPECTOR. 1991. SAS system for linear models. 3rd ed. SAS Institute, Inc., Cary, NC.
- MARRA, P. P., AND R. T. HOLMES. 2001. Consequences of dominance-mediated habitat segregation in American Redstarts during the nonbreeding season. Auk 118:92–104.
- MATHOT, K. J., AND R. W. ELNER. 2004. Evidence for sexual partitioning of foraging mode in Western Sandpipers (*Calidris mauri*) during migration. Canadian Journal of Zoology 82: 1035–1042.
- MYERS, J. P. 1981. A test of three hypotheses for latitudinal segregation of the sexes in wintering birds. Canadian Journal of Zoology 59: 1527–1534.
- NEBEL, S., D. B. LANK, P. D. O'HARA, G. FERNÁNDEZ, B. HAASE, F. DELGADO, F. A. ESTELA, L. J. EVANS OGDEN, B. HARRINGTON, B. E. KUS, J. LYONS, B. ORTEGO, J. Y. TAKEKAWA, N. WARNOCK, AND S. E. WAR-NOCK. 2002. Western Sandpiper (*Calidris mauri*) during the nonbreeding season: spatial segregation on a hemispheric scale. Auk 119:922–928.
- O'HARA, P. D., G. FERNÁNDEZ, D. B. LANK, F. BECERRIL, AND H. DE LA CUEVA. 2005. Life history varies with migratory distance in Western Sandpipers (*Calidris mauri*). Journal of Avian Biology 36:191–202.

- O'HARA, P. D., D. B. LANK, AND F. S. DELGADO. 2002. Is the timing of moult altered by migration? Evidence from a comparison of age and residency classes of Western Sandpipers *Calidris mauri* in Panamá. Ardea 90:61–70.
- PAGE, G., AND B. FEARIS. 1971. Sexing Western Sandpipers by bill length. Bird-Banding 42: 297–298.
- PAGE, G., B. FEARIS, AND R. JUREK. 1972. Age and sex composition of Western Sandpipers on Bolinas Lagoon. California Birds 3:79–86.
- PARKER, G. A., AND W. J. SUTHERLAND. 1986. Ideal free distributions when individuals differ in competitive ability: phenotype limited free models. Animal Behaviour 34:1222–1242.
- PIERSMA, T., A. KOOLHAAS, AND J. JUKEMA. 2003. Seasonal body mass changes in the Eurasian Golden Plover *Pluvialis apricaria* staging in the Netherlands: decline in late autumn mass peak correlates with increase in raptor numbers. Ibis 145:565–571.
- RODRIGUES, A. M., S. MEIRELES, T. PEREIRA, A. GAMA, AND V. QUINTITO. 2006. Spatial patterns of benthic macroinvertebrates in intertidal areas of a Southern European estuary: the Tagus, Portugal. Hydrobiologia 55:99–113.
- RUIZ, G. M., P. G. CONNORS, S. E. GRIFFIN, AND F. A. PITELKA. 1989. Structure of a wintering Dunlin population. Condor 91:562–570.
- SAS INSTITUTE. 2002. SAS/STAT user's guide. Version 8.2. SAS Institute, Inc. Cary, NC.
- SHEPHERD, P. C., AND D. B. LANK. 2004. Marine and agricultural habitat preferences of Dunlin wintering in British Columbia. Journal of Wildlife Management 68:61–73.
- SHEPHERD, P. C., D. B. LANK, B. D. SMITH, N. WARNOCK, G. W. KAISER, AND T. W. WIL-LIAMS. 2001. Sex ratios of Dunlin wintering at two latitudes on the Pacific coast. Condor 103: 351–357.

- SUTHERLAND, T. F., P. C. F. SHEPHERD, AND R. W. ELNER. 2000. Predation on meiofaunal and macrofaunal invertebrates by Western Sandpipers (*Calidris mauri*): evidence for dual foraging modes. Marine Biology 137:983–993.
- SUTHERLAND, W. J. 1996. From individual behaviour to population ecology. Oxford University Press, Oxford, UK.
- TRIPP, K. J., AND J. A. COLLAZO. 1997. Nonbreeding territoriality of Semipalmated Sandpipers. Wilson Bulletin 109:630–642.
- WARNOCK, N. 1990. Apparent age-segregation of Dunlin within Bolinas Lagoon – a preliminary study. Wader Study Group Bulletin 60:27–31.
- WARNOCK, N. 1994. Biotic and abiotic factors affecting the distribution and abundance of a wintering population of Dunlin. Ph.D. dissertation, University of California, Davis and San Diego State University, San Diego, CA.
- WARNOCK, S. E. G., AND J. TAKEKAWA. 1995. Habitat preferences of wintering shorebirds in a temporally changing environment: Western Sandpipers in the San Francisco Bay estuary. Auk 112:920–930.
- WARNOCK, S. E. G., AND J. TAKEKAWA. 1996. Wintering site fidelity and movement patterns of Western Sandpipers *Calidris mauri* in the San Francisco Bay estuary. Ibis 138:160–167.
- WHITFIELD, D. P. 2003. Predation by Eurasian Sparrowhawks produces density-dependent mortality of wintering Redshanks. Journal of Animal Ecology 72:27–35.
- YDENBERG, R. C., R. W. BUTLER, D. B. LANK, C. G. GUGLIELMO, M. LEMON, AND N. WOLF. 2002. Trade-offs, condition dependence and stopover site selection by migrating sandpipers. Journal of Avian Biology 33:47–55.
- ZHARIKOV, Y., AND G. A. SKILLETER. 2002. Sexspecific intertidal habitat use in subtropically wintering Bar-tailed Godwits. Canadian Journal of Zoology 80:1918–1929.